Cambridge University Caving Club Expedition 2018 in the Loser Plateau and Schwarzmooskogel Hohlensystem

**Ruairidh Macleod** 

Not a picture of a cave ...

CUCC Expedition 2018

6 weeks: 7th July to 18th August

Training of new expedition cavers and survey software development

Continued extension and surveying of the Schwarzmooskogelhohlensystem


24 university student members

4 main caves focused on for new discovery

Surface survey and prospecting of new entrances on Loser Plateau

Mandatory picture of cave... Impressive formations in the new extensions of FischGesicht Hohle

Photo: Mike Butcher











Stone Bridge Top Camp Bivvy on the Loser Plateau

Photos: Tom Crossley; George Breley





# Electronic innovations for improving the expedition

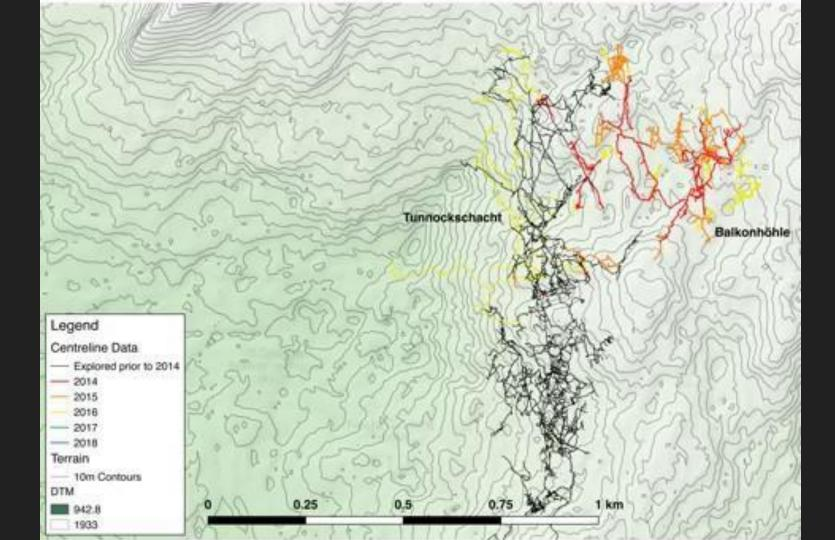


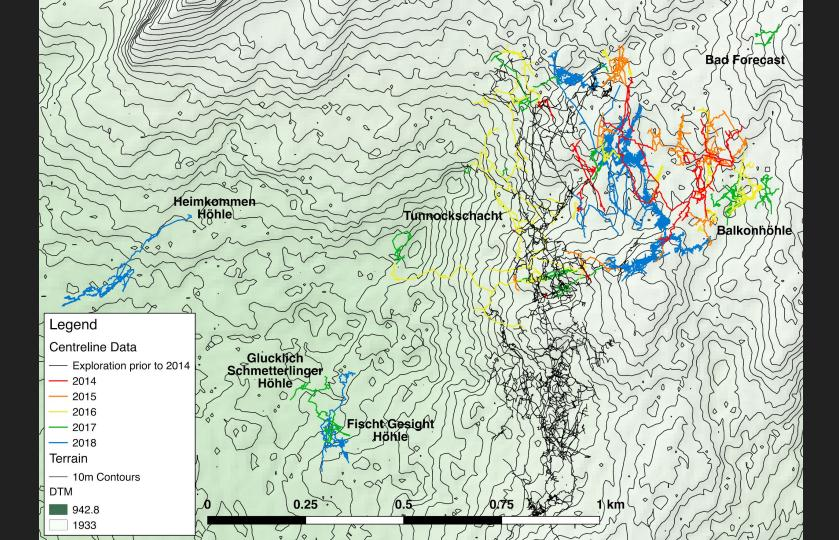
### Digital survey data and GIS, and general expedition "nerding"



Photos: Rob Watson; Becka Lawson; George Breley.









## Extent of discovered cave in 2017 (plan)

Plan Facing 000°



## Extent of discovered cave in 2018 (plan)

Plan



Facing 000°

m

5km

### Extent of discovered cave in 2017 (elevation)

Elevation Facing 00° 135°

1 ----




2km

T

### Extent of discovered cave in 2018 (elevation)

Elevation Facing 00° 135°

m

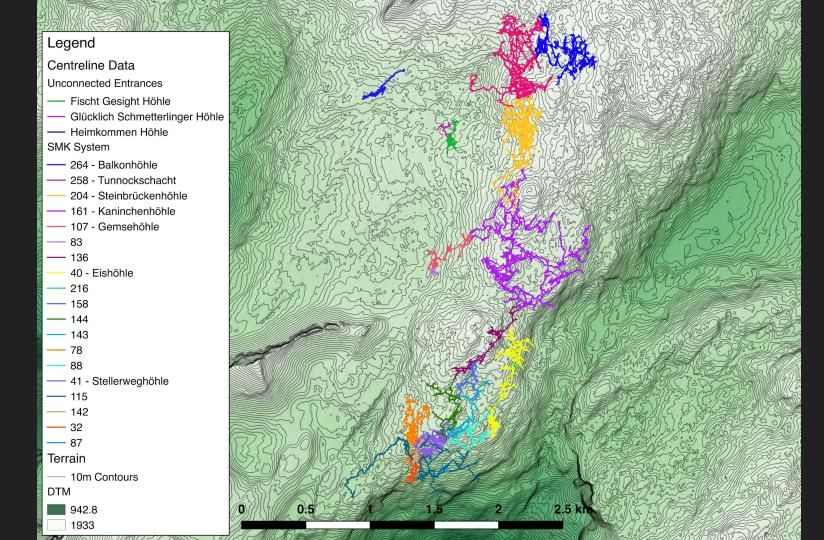


2km

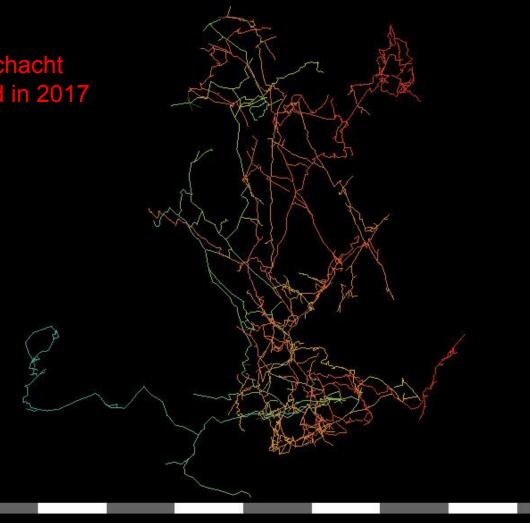
#### The SMK System as of 2018

Total processed survey length so far: 131.98km New length from 2018

extensions: 5.7km



Extent of Tunnockschacht discovered in 2017 (plan)

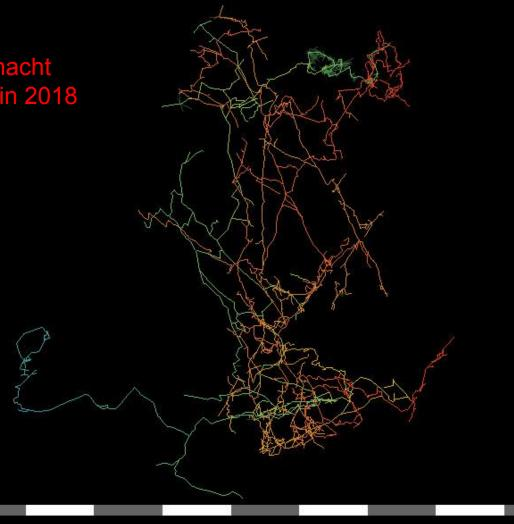


Plan Facing

1km




Extent of Tunnockschacht discovered in 2018 (plan)

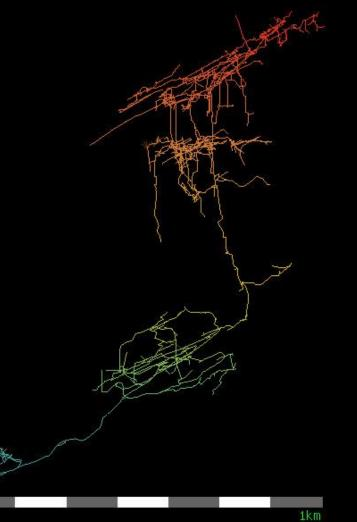


Plan Facing


1km



Extent of Tunnockschacht discovered in 2017 (elevation)




Elevation Facing 00° 000°



Extent of Tunnockschacht discovered in 2018 (elevation)

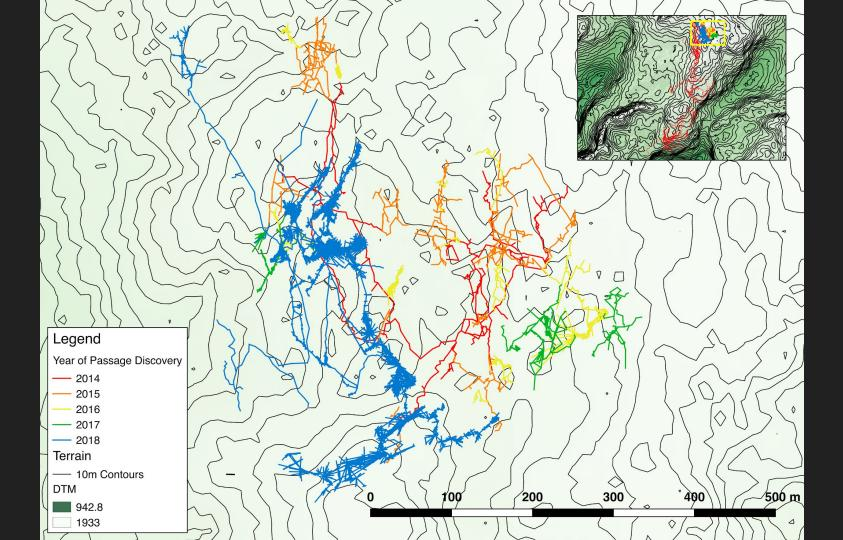


Elevation Facing 00° 000°

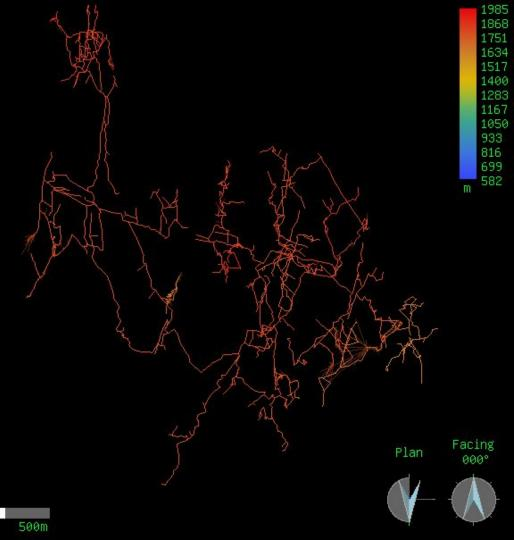




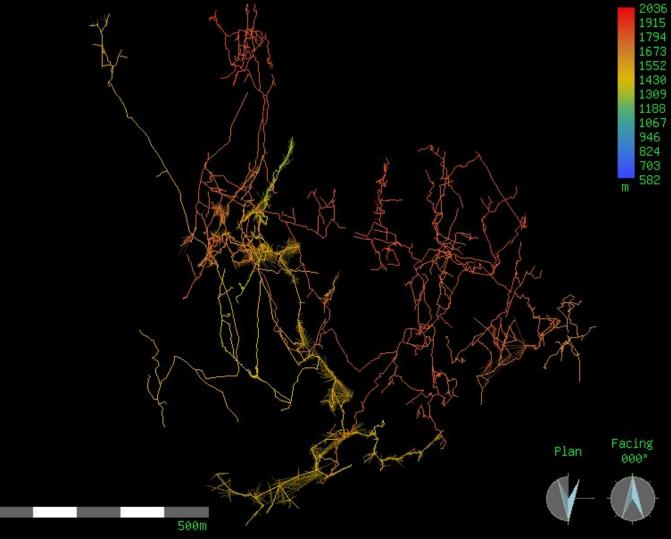




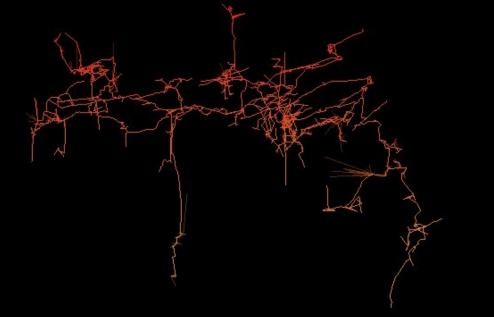
#### Extent of Balkonhohle discovered in 2017 (plan)



#### Extent of Balkonhohle discovered in 2018 (plan)




#### Extent of Balkonhohle discovered in 2017 (elevation)



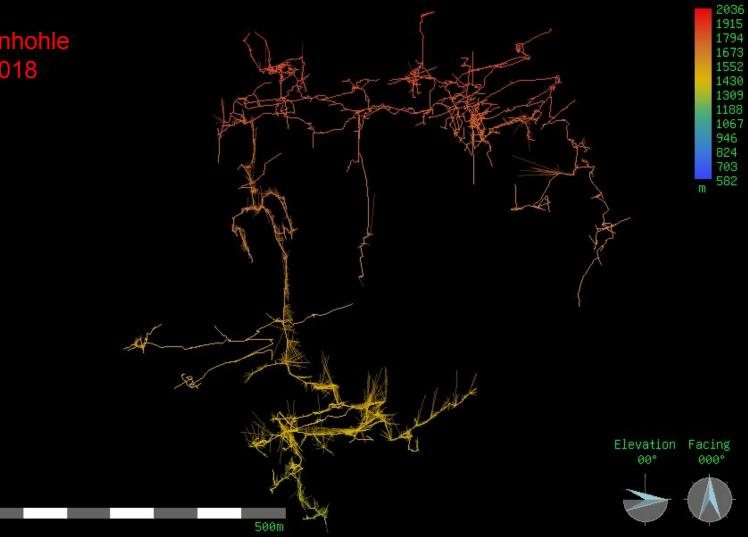


m




500m

#### Extent of Balkonhohle discovered in 2018 (elevation)





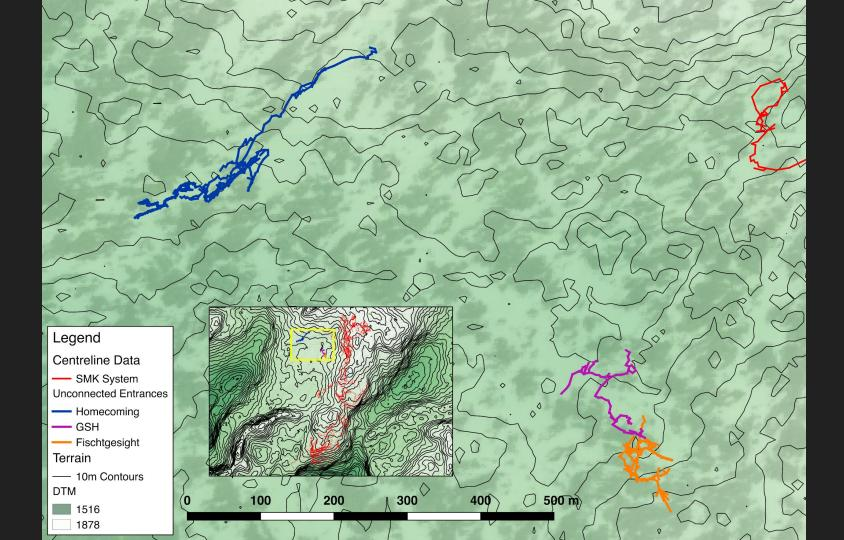













## Extent of Homecoming and Fischgesicht discovered in 2017 (plan)







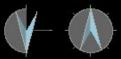




## Extent of Homecoming and Fischgesicht discovered in 2018 (plan)



Plan



Facing

000°

1430 1309

1188 1067

m


1km

## Extent of Homecoming and Fischgesicht discovered in 2017 (elevation)



500m





1400

1283

1050

699 582

m


	15

## Extent of Homecoming and Fischgesicht discovered in 2018 (elevation)



Elevation Facing 00° 090°

m




500m



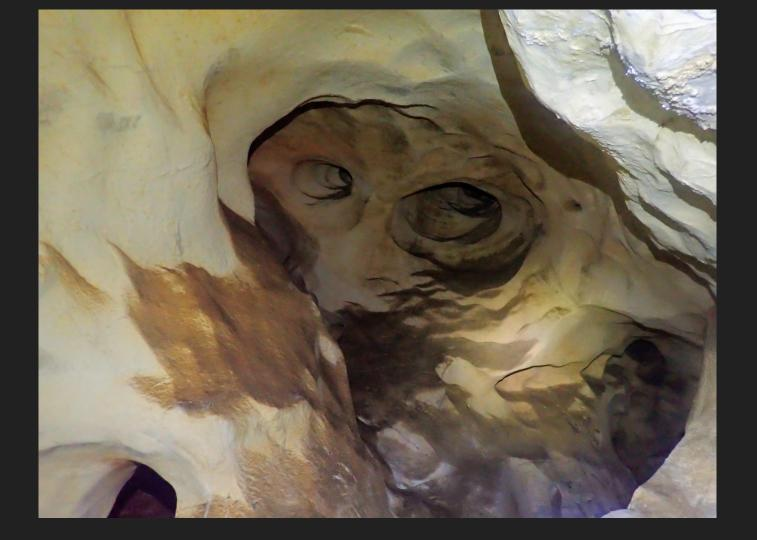
# Homecoming cave






## Fishface cave











#### Legend

Centreline Data

SMK System
Schonberg System
(Some) Unconnected Entrances

C

D.

00

25

20

5.

S

5

.0

En

0

0)

.dr

C

05

N

0

00

5 km

0

0

Fischtgesight

- GSH

— Homecoming

Terrain

— 25m Contours DTM

849 1926



Survivors the morning after the CUC and Arge Grabenstatten barbecue night

### Thanks to:

Katey Bender, Martin Green and Wookey for assistance in maps and surveys

Haydon Saunders, Tom Crossley, Wookey, Rachel Turnbull, Rob Watson and Nadia Cherradi-Raeburn for help in organising the expedition

Expedition members: Adam Aldridge, Adam Henry, Adelaide de Diesbach, Alex Sterling, Anthony Day, Becka Lawson, Cat Henry, Chris Densham, Christopher Holt, Dickon Morris, Frank Tully, George Breley, Haydon Saunders, Jacob Puhalo-Smith, Jim Blackford, Jon Arne Toft, Julia-Day, Lisa Smith, Luke Stangroom, Lydia Leather, Mark Shinwell, Max Weiser, Michael Holliday, Michael Sargent, Mike Butcher, Nadia Cherradi-Raeburn, Natalie Uomini, Olly Hall, Paul Fox, Phil Underwood, Philip Sargent, Philip Withnall, Rachel Turnbull, Radost Waszkiewicz, Ruairidh Macleod, Ryan Boultbee, Todd Rye, Tom Crossley, Typhon King and Wookey









### The GHAR PARAU FOUNDATION Funding British Cave Exploration and Cave Science

Photo: Ruairiidh Macleod